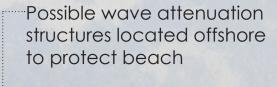


Environmental sculpture integrated with trees



Existing pathway to be replaced by boardwalk extending along northern promontory to western side



Viewing platform with shelter extends into river

Native reeds and shoreline vegetation re-established to river edge above beach



Boardwalk traverses wetland zone





Natural landscape interpreted in sculpture

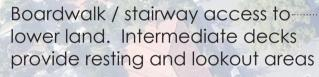
Artwork expressed as building foundation and earth form



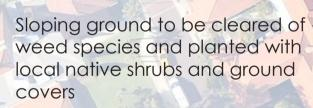
Coloured concrete pathway link

Degraded sloping ground to be cleared of weed species and planted with local native shrubs and ground covers

Local native shade trees



Trellised shade structure and patio overlooks parkland





Dry grass

parkland

Shelter / pavilion provides focal point and incorporates water feature recognizing earlier use of well at this location

Existing concrete pathway

removed adjacent yacht club

boundary and planted with shrubs

views of boat storage

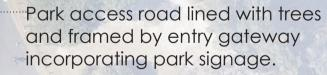
Artworks interpreting past uses of area (including cricket pitch) extend throughout space and integrate with structures and paving

Artwork / earth forms interpret previous buildings in this location

Boardwalk over wetland

Storm water collection basin planted with wetland species, seasonally inundated

Link to dual use path along river



Red asphalt carpark with capacity for ~ 80 bays. Storm water runoff directed to nearby collection basin on eastern boundary

Local native low shrubs and ground covers frame turfed areas



Use of coreten steel in structures or sculpture

Existing trees retained where possible

Children's play area

beneath existing trees

Picnic area with barbecues

Potential overflow carpark area linked to existing carpark. Form surface of turf with subsurface reinforcement

"Irrigated turf utilising mix of scheme and bore water extends from street into park interior.
Salt tolerant turf species to be planted to ensure growth with low water quality









---Park access

links to street